1st Quarter March 3, 2015



Financials

- Cash Balances as of December 31, 2014
 - **\$153,062.31**
- YTD Expenditures
 - **\$18,306.34**
- 2nd Quarter Expenditures
 - **\$4,023.88**
- Approval of Claims



- Basin Updates
 - Senate Bill No. 216




- Basin Updates
- New SJRBC Website
 - www.sjrbc.com





- Basin Updates
- New SJRBC Website
- St. Joseph River Basin Filter Strip Initiative





- Basin Updates
- New SJRBC Website
- St. Joseph River Basin Filter Strip Initiative
- Regional Conservation Partnership Program
 - \$13.6 million St. Joseph River Watershed
 Conservation Partnership
 - Michigan Department of Agriculture and Rural Development
 - Bi-state initiative



- Basin Updates
- New SJRBC Website
- St. Joseph River Basin Filter Strip Initiative
- Regional Conservation Partnership Program
- 2016 IWLA Sponsorship

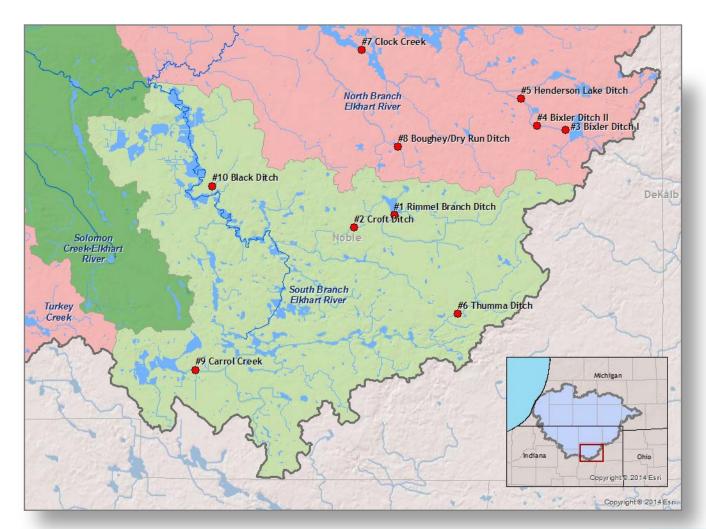




- Basin Updates
- New SJRBC Website
- St. Joseph River Basin Filter Strip Initiative
- Regional Conservation Partnership Program
- 2016 IWLA Sponsorship
- Water Quality Testing Program

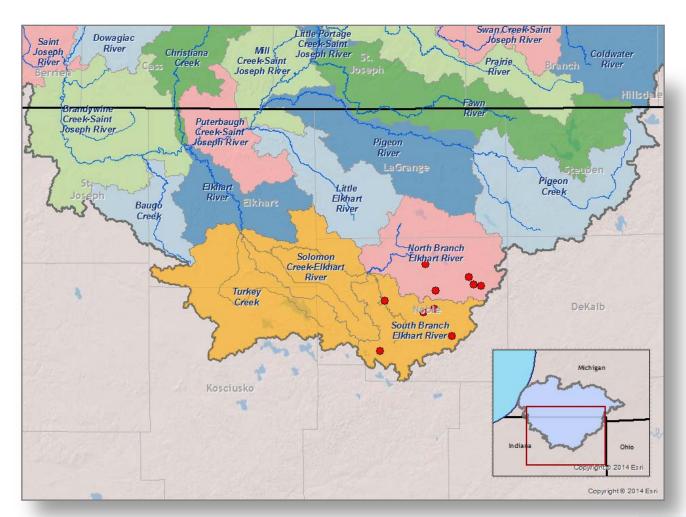


Current Sites






FY16 Proposed Sites






LARE Grant Application – Cobus Creek





- LARE Grant Application Cobus Creek
- Water Quantity Initiatives





- LARE Grant Application Cobus Creek
- Water Quantity Initiatives
- Contracts







- LARE Grant Application Cobus Creek
- Water Quantity Initiatives
- Inter-local Agreement
- Noble County Lake Gauges
 - Mick Newton Director, Noble County EMA



WEST LAKES EVACUATION PLAN

Presented by
Noble County Emerger

Noble County Emergency Management Agency

Sylvan Lake Dam

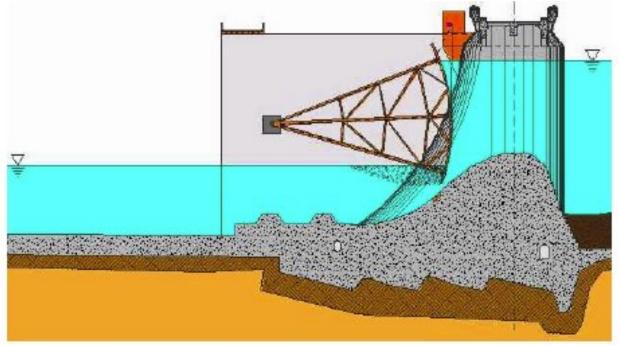


Risk

- Sylvan Lake Dam Statistics
 - 630 Acres
 - Last Assessment 2008
 - Condition Fair
 - Hazard Classification High
 - Failed 4 times: 1839, 1844, 1855, 1877.

Emergency Options

Tainter Gate



• Evacuation of West Lakes Area (First!)

Emergency Plans

- Two Separate plans- Same basic purpose
 - Sylvan Lake Dam Emergency Action Plan (EAP)
 - Rome City Conservancy District Response
 - Reduce the risk to life
 - (Secondary) minimize property damage
 - West lakes Evacuation Plan
 - Noble County Sheriff Response
 - •Provide for the safety of citizens through warning, evacuating, and sheltering

Unusual Event Detection and Level Determination

Unusual Event

• "An event that takes place or a condition which develops that is not normally encountered in the routine operation of the dam and/or reservoir."

Observation/Detected by:

- RCCD board members
- Law enforcement
- The public

Unusual Event Detection and Level Determination

Event Level <u>Determination</u> by RCCD

Event Level 3

 A slowly developing situation that may endanger the structural integrity of the dam.

Event Level 2

 An emergency Event that is defined as rapidly developing and could lead to dam failure

Event Level 1

Imminent dam failure and/or flash flooding downstream

Unusual Event Detection and Level Determination

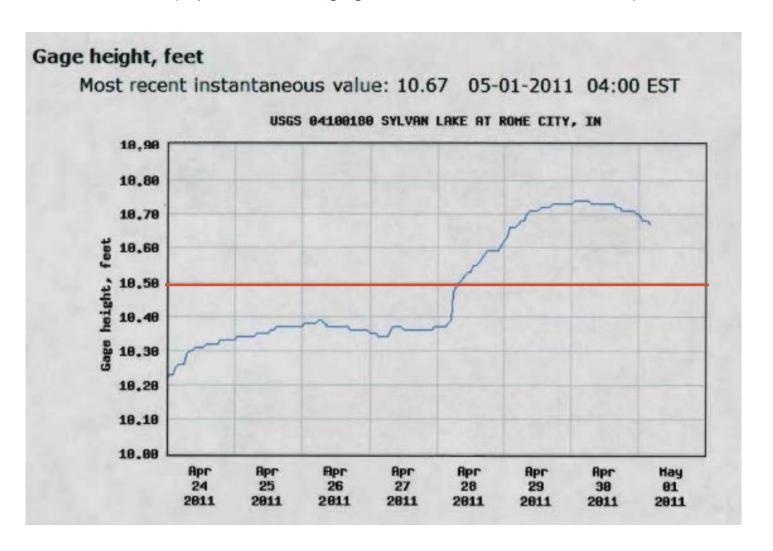
("PMF" means Probable Maximum Flood)

	TABLE 1.1	
EVENT LEVEL	DETERMINATION	GUIDANCE

Event	Observation	Event Level
Flooding	Reservoir water surface greater than Elevation 917.5 ft., NGVD (10.5 ft on the staff gage). During the PMF design event, only 2.5 hours remain before the tainter gate is engaged.	3
	Reservoir water surface greater than Elevation 918.0 ft., NGVD (11.0 ft on the staff gage) and rising. During the PMF design event, only 1.5 hours remain before the tainter gate is engaged.	2
	Reservoir water surface greater than Elevation 918.3 ft., NGVD (11.3 ft on the staff gage) and rising. During the PMF design event, only 1 hour remains before the tainter gate is engaged. Flooding of downstream homes is imminent.	1

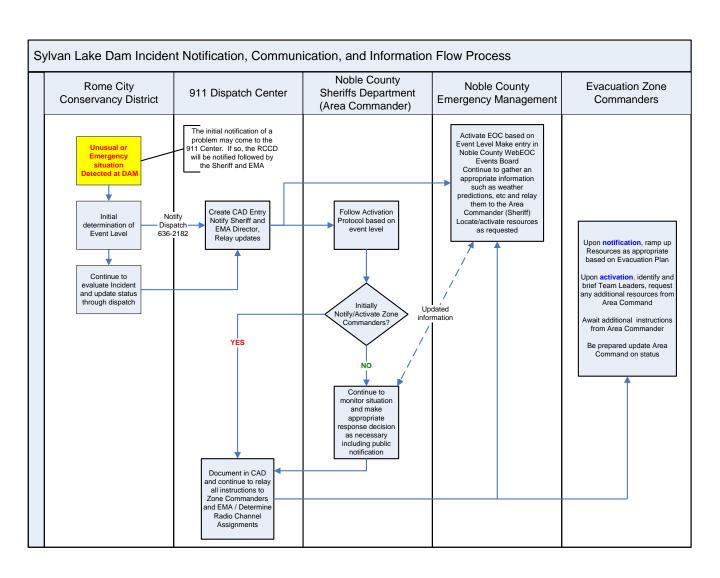
Sylvan Lake, Apr 30, 2011 – 10.74 ft

(http://waterdata.usgs.gov/in/nwis/uv?site_no=04100180)





Communications Flow Process



Evacuation Plan Check-Lists

Level Three Event

Determined by RCCD

Area Commander

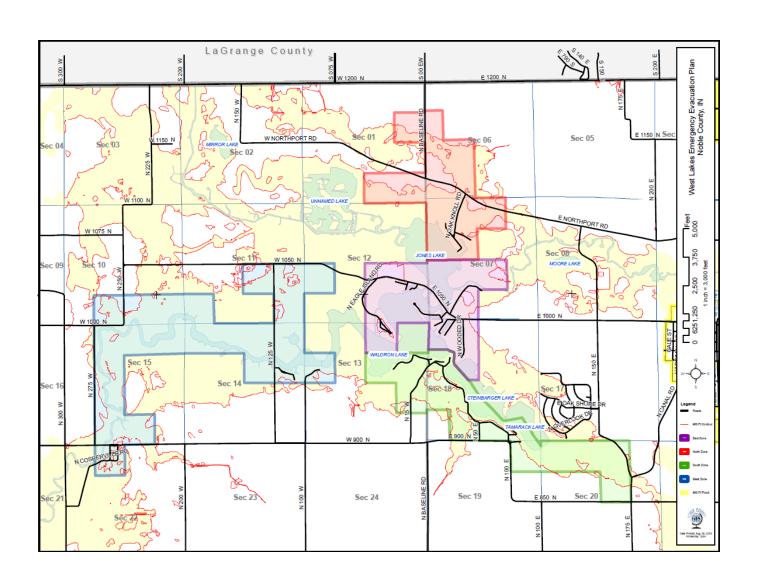
- Receive briefing from the RCCD representative on the situation.
- ☐ Contact Zone Incident Commanders and give Briefing and any instructions.
- ☐ Contact Emergency Management and:
 - Request entry in Noble County Events Board, WebEOC.
 - Request periodic intelligence reports if available.
- ☐ Take any other action deemed necessary.
 - Note: At this level, it is the Area Commanders option to manage this incident remotely as long as proper communications & webaccess is available.

On-call EOC Manager

- $\ \square$ Receive briefing from Area Commander.
- □ Activate EOC to at least a level-4 status, Notify appropriated staff of situation
 - Note: A Level-4 EOC activation may be accomplished remotely as long as proper communications & web-access is available.
- ☐ Create incident in Noble County Events Board, WebEOC and update as needed.
- ☐ Continue to monitor situation until deactivated by Area Commander.

Gather "data", organize as "Information", from this make a "predication" (Intelligence)

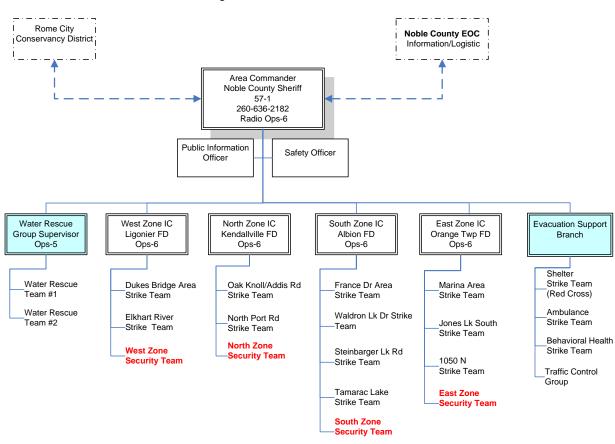
Evacuation Zones



Area Command Organizational Chart

West Lakes Area

Emergency Evacuation Plan Organizational Chart



Strike-Team Book

WEST LAKES EVACUATION: N STEINBARGER LAKE DR (NORTH AREA)

Date Printed: 10/4/2011

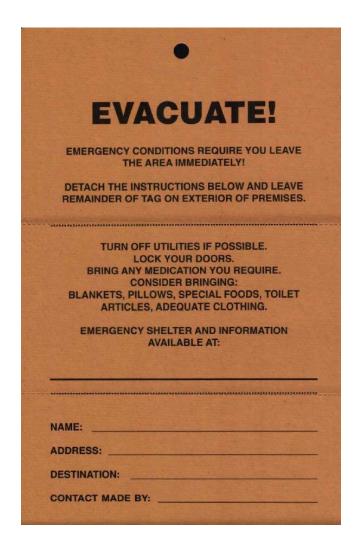
Emergency Management Agency

107 Weber Rd, Albion, IN 46701 Phone: 260-636-2938



House # (Latitude/Longitude)	NAME	EVACUATE?	DESTINATION?	RESPONDER
N STEINBARGER LAKE DR				
9644 N STEINBARGER LAKE DR, 41°29'23.441"/-85°25'12.769"		Y / N		
9662 N STEINBARGER LAKE DR, 41°29'24.204"/-85°25'13.229"		Y / N		
9667 N STEINBARGER LAKE DR, 41°29'23.396"/-85°25'14.422"		Y / N		
9672 N STEINBARGER LAKE DR, 41°29'25.292"/-85°25'13.656"		Y / N		
9680 N STEINBARGER LAKE DR, 41°29'26.445"/-85°25'13.692"		Y / N		
9696 N STEINBARGER LAKE DR, 41°29'26.877"/-85°25'13.667"		Y / N		
9701 N STEINBARGER LAKE DR, 41°29'24.845"/-85°25'14.984"		Y / N		
9710 N STEINBARGER LAKE DR, 41°29'27.604"/-85°25'13.783"		Y / N		
9728 N STEINBARGER LAKE DR, 41°29'28.149"/-85°25'13.270"		Y / N		
9785 N STEINBARGER LAKE DR, 41°29'28.708"/-85°25'16.350"		Y / N		
9790 N STEINBARGER LAKE DR, 41°29'29.522"/-85°25'15.174"		Y / N		
9842 N STEINBARGER LAKE DR		N/ / NI		

Team Evacuation Tag



Recovery

- If it isn't documented... It didn't happen!(FEMA)
- All Zone Commanders have an ICS-214 "Unit Log" on the back cover of their book
- Appoint a scribe!

ACTIVITY LOG (ICS 214)

1. Incident Name	:	2. Operational Period:	Date From: Date To: Time From: Time To:
3. Name:		4. ICS Position:	5. Home Agency (and Unit):
6. Resources As	signed:		
N	ame	ICS Position	Home Agency (and Unit)
. Activity Log:			
Date/Time	Notable Activities	5	

West Lakes Evacuation Plan

- We have tried to provide you with all the information/tools that you will need
- It was not our intent to micro-manage you!
 - The Zone Commander has tactical control of their area and how the evacuation is managed
- The priorities are still:
 - Life Safety (Including Responders)
 - Incident Stabilization
 - Property Preservation

Questions?



DAVE PRESENT



1st Quarter March 3, 2015



Next Meeting June 2nd, 2015



SJRBC Symposium - May 15th, 2015 - Fernwood Botanical Gardens, Niles, MI